



### Landscape Vision – Site Analysis

**Surrounding Land Uses** 





# Landscape Vision – Site Analysis

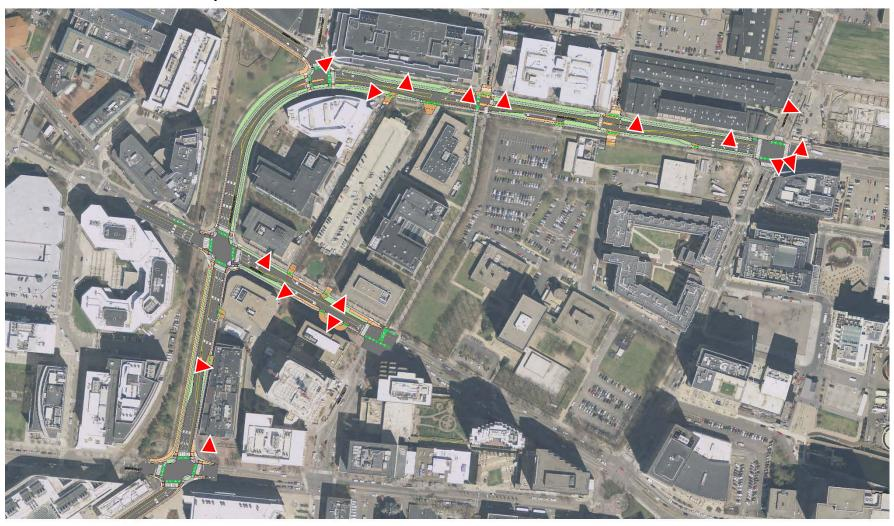
#### **Pedestrian Movements**





### Landscape Vision – Site Analysis

**Ground Floor Activity** 





# Landscape Framework



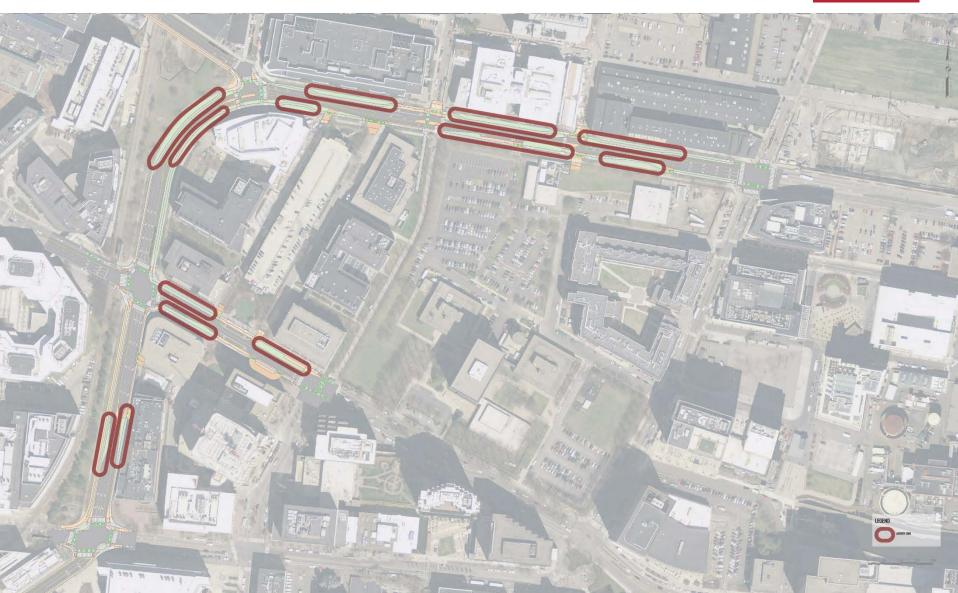


# Landscape Layers – Transportation



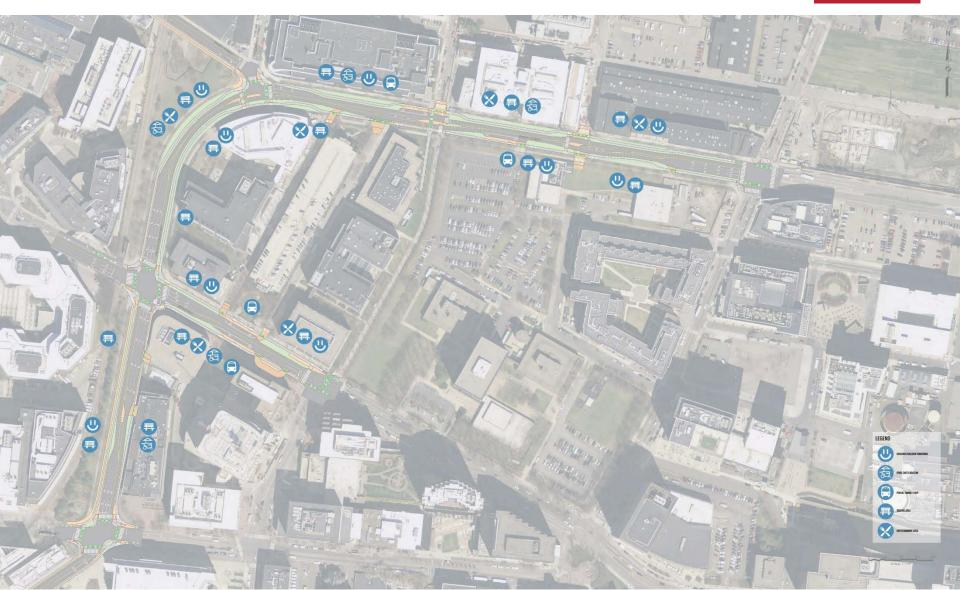
# Landscape Layers – Streetscape Activation





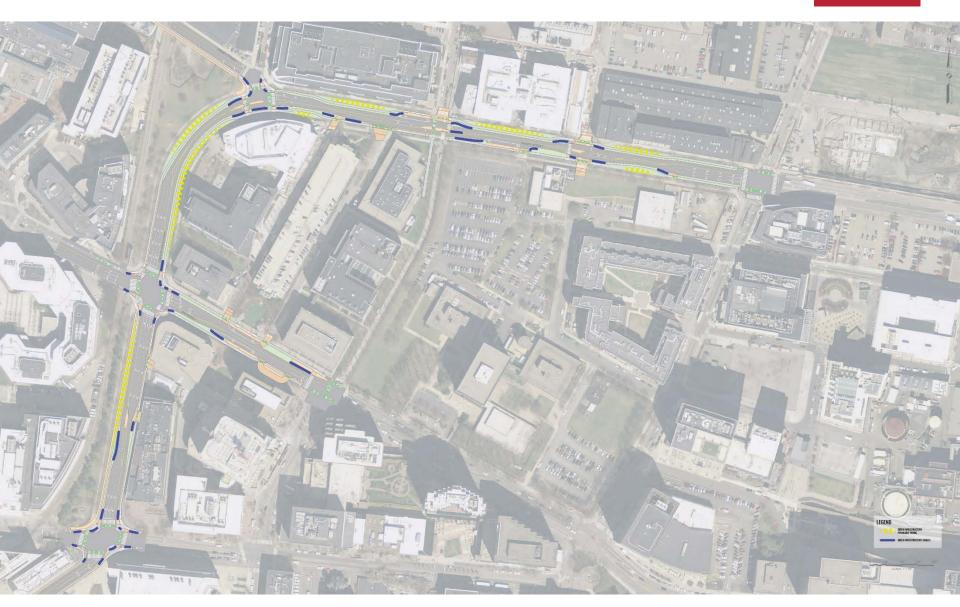
# Landscape Layers – Streetscape Activation







#### Landscape Layers – Green Infrastructure



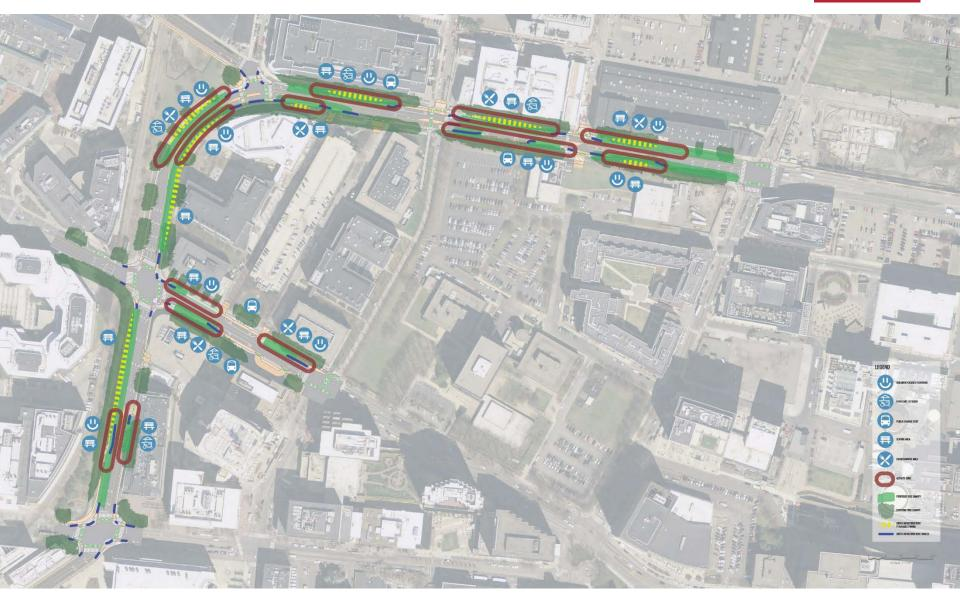


# Landscape Layers – Tree Canopy





# Landscape Layers - Composite





# **Landscape Vision**





#### Landscape Vision – Design Concepts

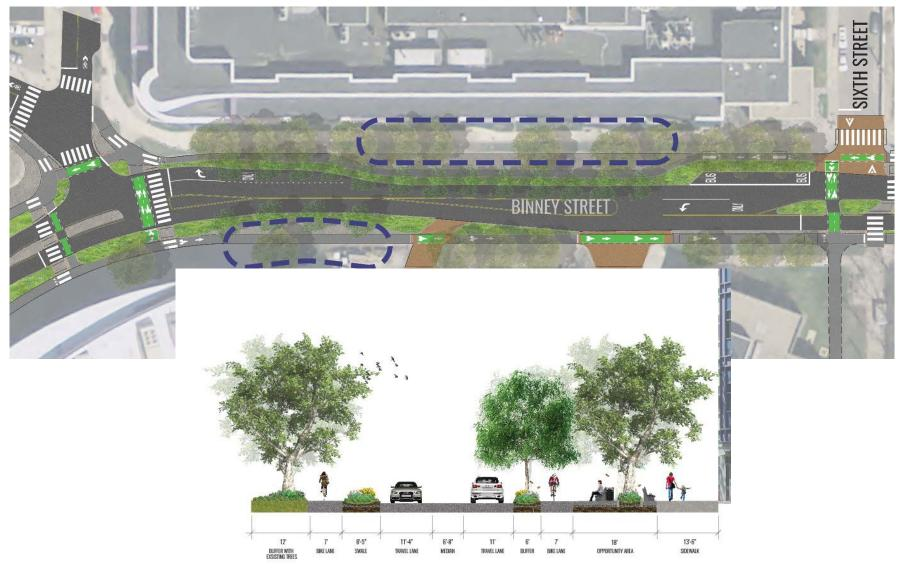
Binney Street between Fifth and Sixth Streets





# Landscape Vision – Design Concepts

Binney Street between Sixth and Fulkerson Streets





# Landscape Vision – Design Concepts

Broadway between Ames and Galileo Galilei Way



