Ames Place Open Space

Concept Design - CDD Review

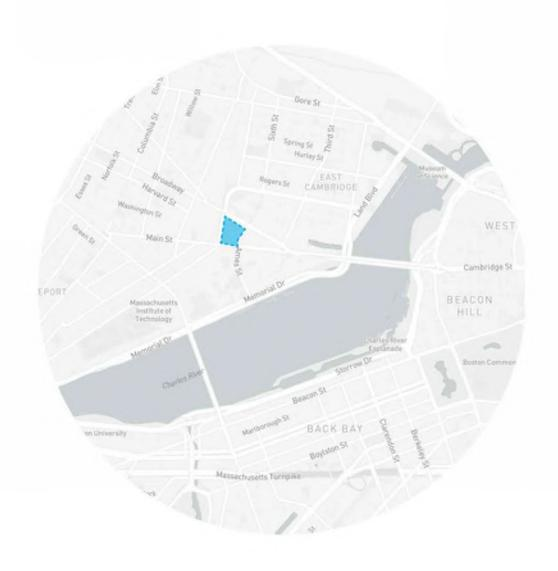


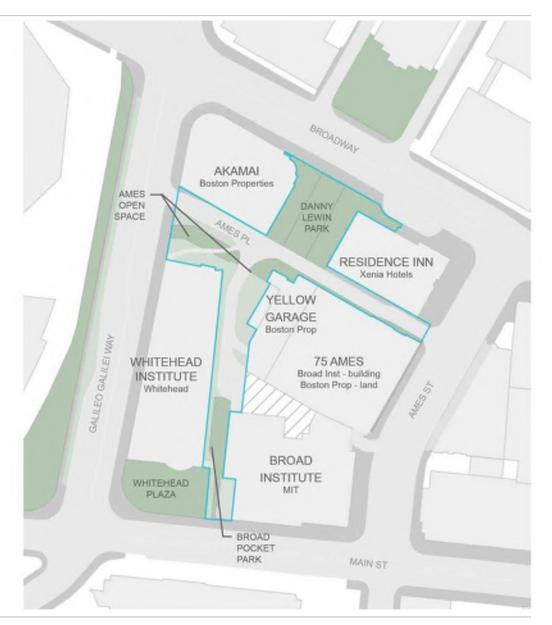


mikyoung kim design landscape architects

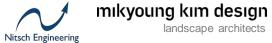
May 28, 2020

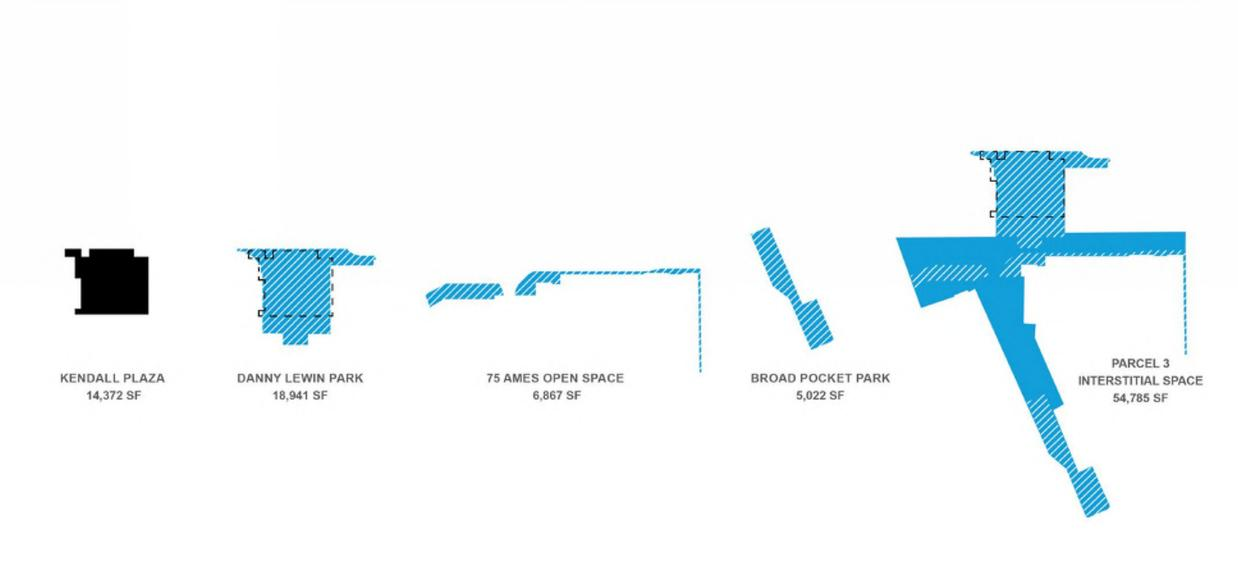
AMES PLACE OPEN SPACE : SITE BOUNDARY
















AMES PLACE OPEN SPACE : EXISTING CONDITIONS

OPPORTUNITIES

Community Engagement
Green Space
Public Art
Enhance Connectivity
Develop Sense of Place
Facilitate Programming
Offer Public Amenities

CAMBRIDGE REDEVELOPMENT AUTHORITY



View from Ames Place toward W. Garage



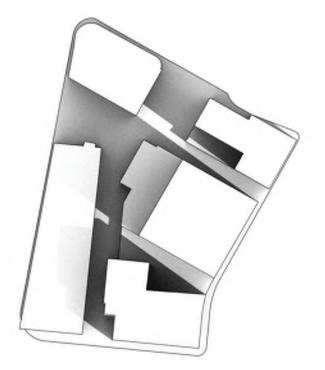
View from Ames St.

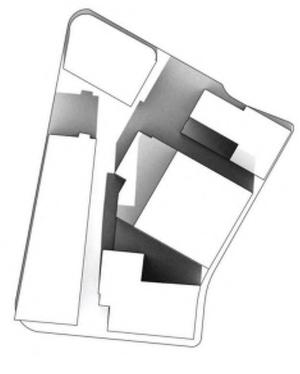


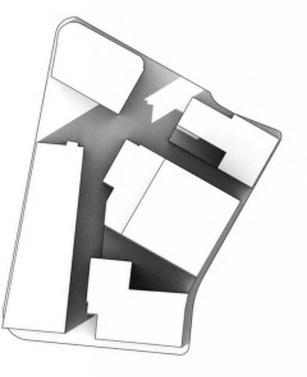
View from Ames Place toward Galileo Way









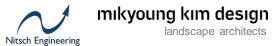



MAR 21 9AM

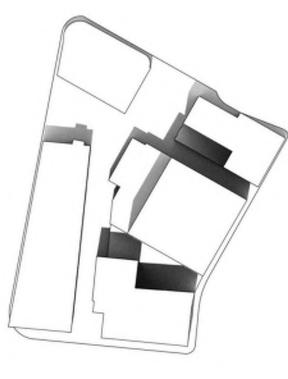
MAR 21 12PM

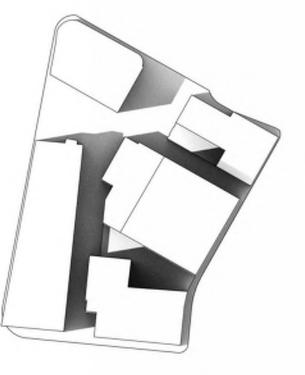
MAR 21 3PM









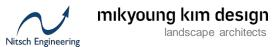


JUN 22 9AM


JUN 22 12PM


JUN 22 3PM











DEC 22 9AM

DEC 22 12PM

DEC 22 3PM



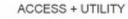


AMES PLACE OPEN SPACE : A CROSSROADS OF INNOVATION AND MORE ...

SITE SURVEY

landscape architects





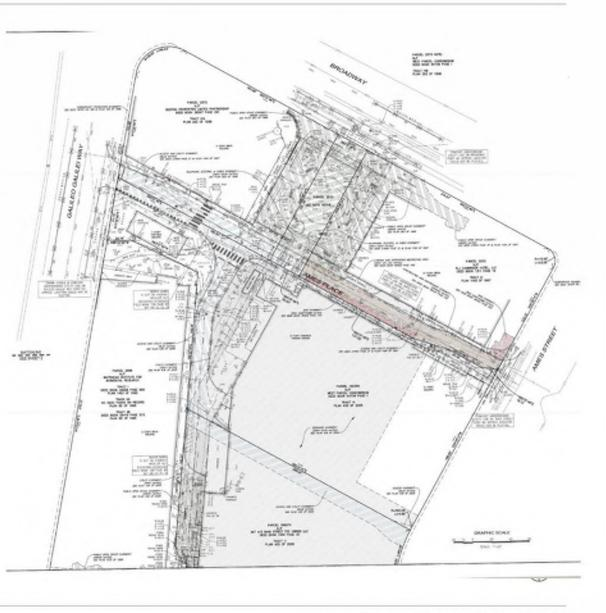




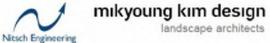
CONSTRUCTION + MAINTENANCE

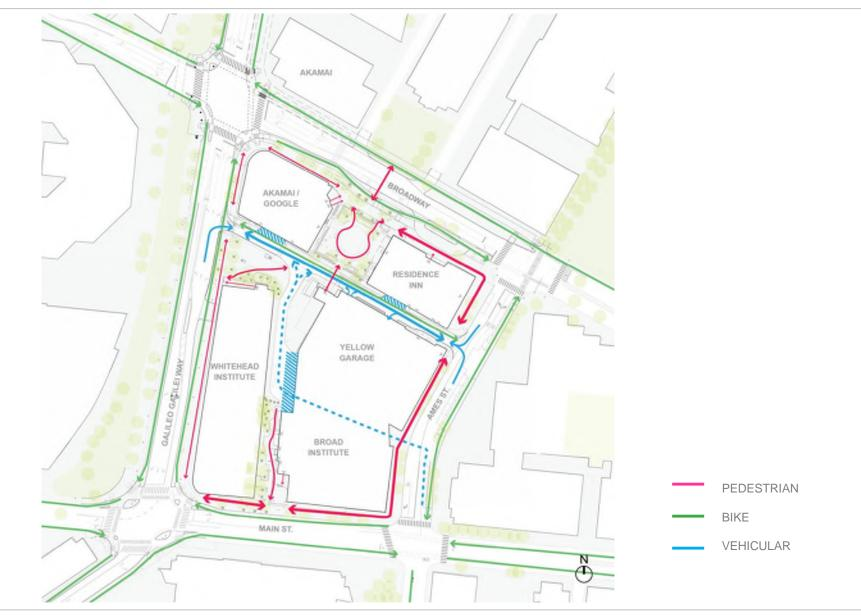
UTILITY EASEMENT



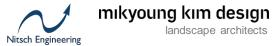


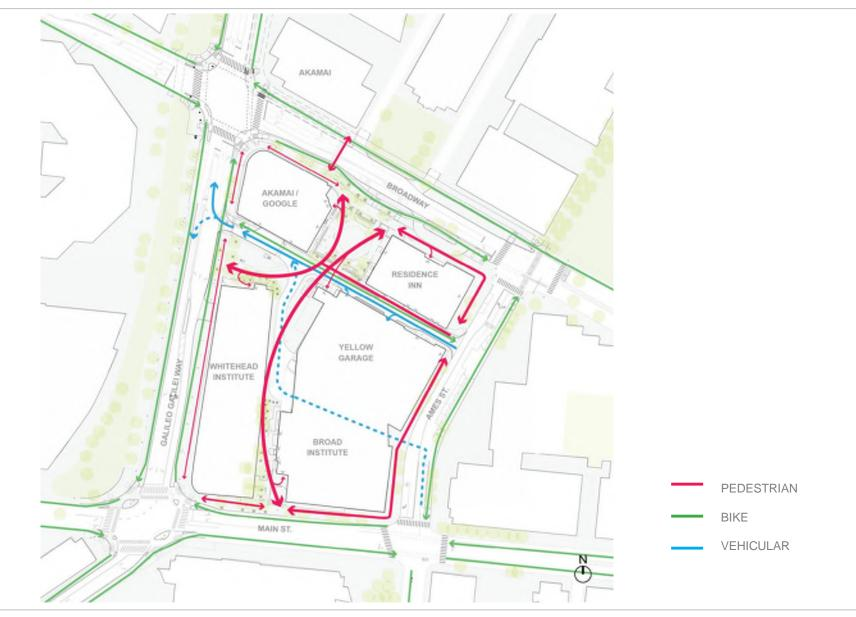















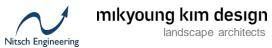


AMES PLACE OPEN SPACE : PEDESTRIAN FOCUSED EXPERIENCE

RECOMMENDATIONS







CURBLESS ENVIRONMENT

VEHICULAR CIRCULATION

EXPANDED SIDEWALK

MIDBLOCK CROSSING

BIKE CIRCULATION





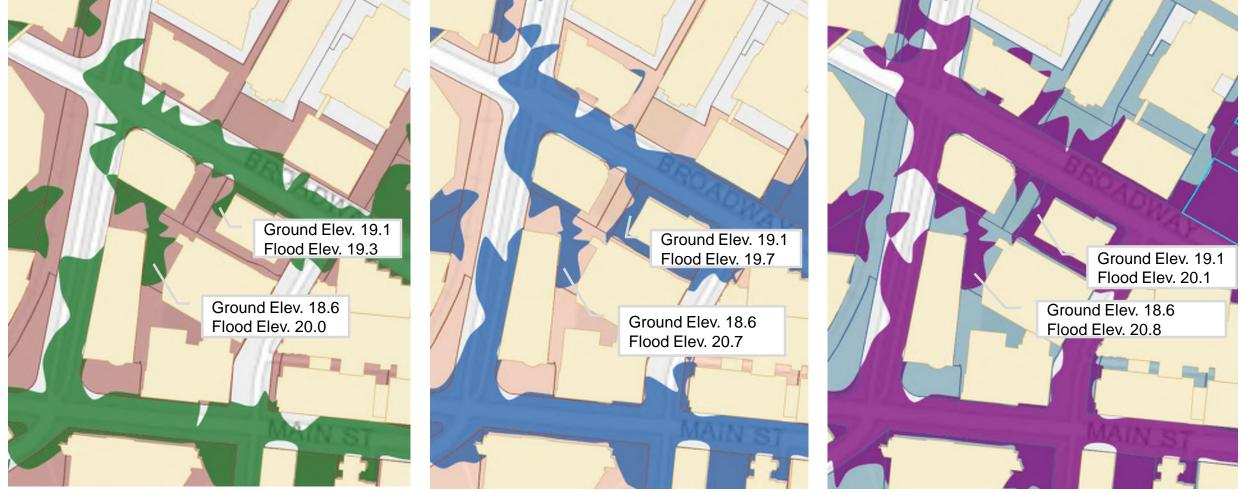


CAMBRIDGE REDEVELOPMENT AUTHORITY



City of Cambridge FloodViewer: Precipitation Flooding

Elevations shown in Cambridge City Base



Present 100-Year Storm

2030 100-Year Storm

2070 100-Year Storm





City of Cambridge FloodViewer

2070 100-Year Sea Level Rise / Storm Surge







Preliminary Stormwater Estimate

Land Cover Areas (sf)				
Roof	146,200			
Site Pavement	33,940			
Lawn/Landscape	23,860			

Stormwater Volume Summary					
	Depth (in.)	Roof Runoff Volume (cf)	Site Runoff Volume (cf)		
2-YEAR	3.26	34,500	9,300		
10-YEAR	5.15	55,500	17,300		
<u>100-YEAR</u>	8.15	88,700	30,600		









Stormwater Opportunity Areas

Considering surface and subsurface constraints

Volume Summary - Storage Areas					
	Area (sf)	Stone Storage (35% Voids) Volume (cf)	Open Storage (100% Voids) Volume (cf)		
Area 1	7,300	10,220	29,200		
Area 2	7,700	10,780	30,800		
Area 3	4,200	5,880	16,800		
Total	19,200	26,880	76,800		



CAMBRIDGE REDEVELOPMENT AUTHORITY





What would you like to see in this space?





POP-UP

KIOSK







MOVABLE **TABLES & CHAIRS**

LUSH VEGETATION WIFI

BIKE REPAIR STATIONS

CREATIVE WAY-FINDING



LIGHTS

CASUAL SEATING

AMPHITHEATER SEATING

SOLAR POWER

ART

LAWN SPACE



TABLES



ADD YOUR OWN IDEA!

Top Answers:

1. Murals, Lush Vegetation 2. Way-Finding, Casual Seating, **Catenary Lights, Interactive Art** 3. Lawn Space, Play Equipment

Interest Level: ••• High Medium Low







What kinds of activities would you like to see?









LIVE PERFORMANCES

ARTS FAIR PUBLIC LECTURES

OUTDOOR MOVIE SCREENING

POP UP STORE / LOCAL CRAFTS

MEETINGS

PONG AGRICULTURE



FOOD TRUCKS



TEMPORARY ART INSTALLATIONS

HOLIDAY MARKETS QUIET LUNCHES

DANCING





IDEA!

ADD YOUR OWN

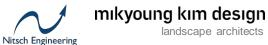
Top Answers:

- **1. Live Performances**
- 2. Boardgames
- **3. Temporary Art Installations**
- 4. Interactive Lighting
- 5. Ping Pong, Holiday Markets, **Quiet Lunches, Play**

Interest Level:







Keep!

- trees
- · flowers
- shrubs
- greenery
- varied vegetation (to add color to existing oversaturation of red brink)
- plaques
- stone

Toss?

- fence
- wood benches
- cars
 - view of gray parking garage (paint it like green garage?)
 - all the brick (vary colors / materials / textures instead)
 - mound (limits use of open space)
 - · less under utilized space
 - paths that directly cut / bifurcate space

Create!

- mini golf
- space with a bit of vertical interest in design (there's no reason to look up today)
- keypad accessible storage shed (for schools / classes / organizers)
- Dorchester canopy @ beach
- rain protected
- · outside covered seating
- fountain
- more color
- adult swings
- · more benches
- replace brick walkway with something more artistic looking
- fun seating

- more benches
- sanctuary space (refuge from surrounding bustle)
- interactive lab
- · one way traffic
- more multipurpose space for varied events
- · lunch tables
- more creative seating (instead of benches, maybe "gathering" spots)
- energy creation (bike to light the lightbulb)
- pleasant walkway
- whimsical art into fixtures & furnishing
- art
- covered dance (ie smooth) space





PROJECT GOALS:

TO CREATE...

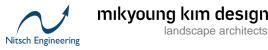
•A SPACE THAT REFLECTS AND INSPIRES KENDALL SQUARE'S CREATIVITY AND INNOVATIVE NATURE

•SAFE AND ACCESSIBLE PEDESTRIAN PATHWAYS WITH IMPROVED WAYFINDING

•A SPACE THAT SUCCESSFULLY BALANCES CONTEMPLATIVE AND ACTIVE USES

•A GREEN AND HEALTHY SPACE AND EMBRACES PLANTS AND PRESERVES TREES





GARDEN PARTY:

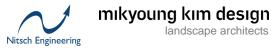
BANDING INTIMATE SPACES NATURAL MATERIALS

VS

REC ROOM:

BOLD COLORS INNOVATIVE CAMPUS OPEN PLAYFUL DESIGN





AMES PLACE OPEN SPACE : GARDEN PARTY (CONCEPT A)

SCHEME 1



CAMBRIDGE REDEVELOPMENT AUTHORITY



AMES PLACE OPEN SPACE : REC ROOM (CONCEPT B)







GARDEN (WITH A LITTLE EXTRA) PARTY:

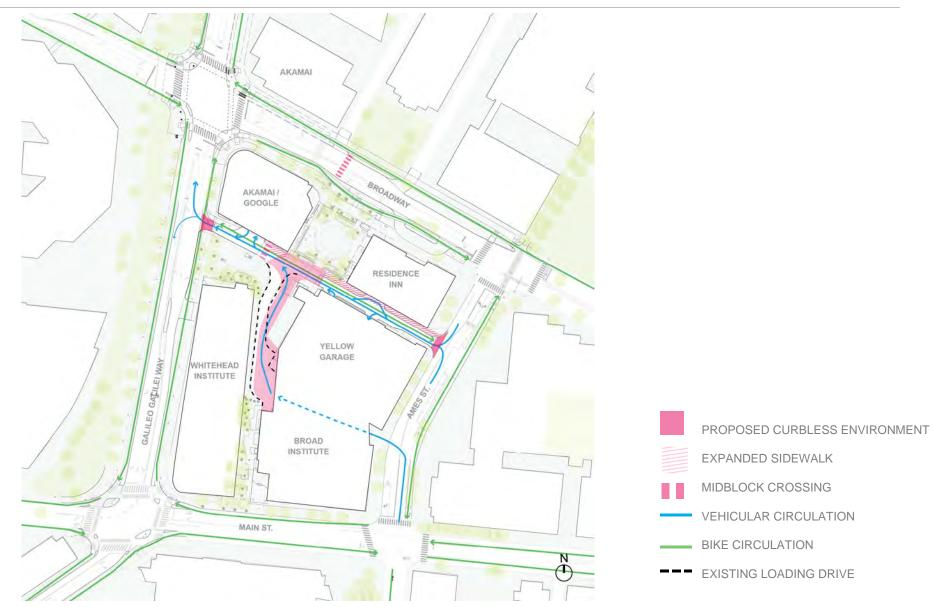
NATURAL MATERIALS BOLD COLORS A SPACE FOR EVERYONE





AMES PLACE OPEN SPACE : PEDESTRIAN FOCUSED EXPERIENCE

RECOMMENDATIONS







APOS -

CONNECTOR

WHITEHEAD

INSTITUTE

RECHARGE NOOKS

CAMBRIDGE REDEVELOPMENT AUTHORITY

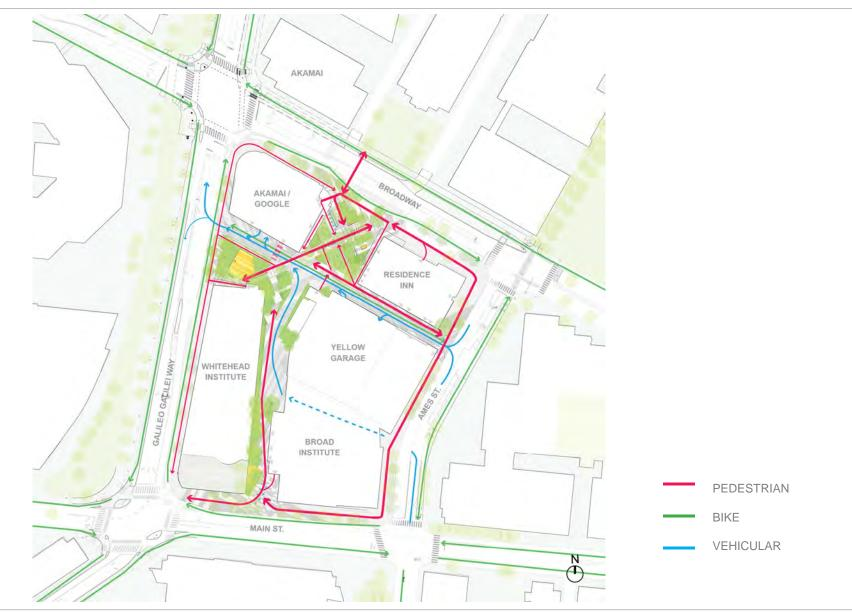
PLAY SPACE

GALILEO GALILEI WAY

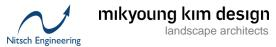






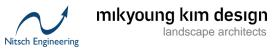






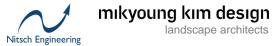












RESILIENCE GOALS:

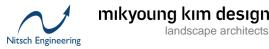
PROJECT SCALE DESIGN CONDISERATIONS / GOALS

SITE LIMITS......RUNOFF RATE REDUCTION 25 YR STORM TO 2" + PHOSPHORUS REDUCTION (CITY OF CAMBRIDGE)

CONTRIBUTING ROOFS......HYDRAULIC CAPACITY / ADDITIONAL STORAGE

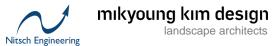
NEIGHBORHOOD......FUTURE RESILIECE TO URBAN FLOOD RISK (2070 CCVA MAPS)











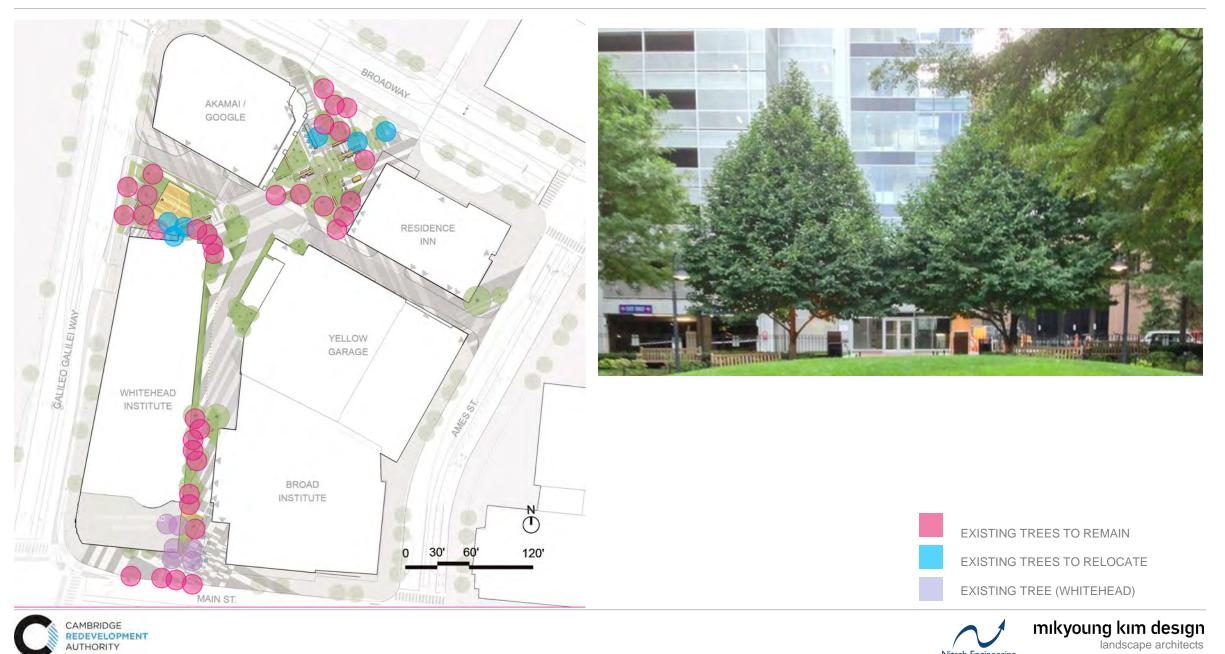
C-->>








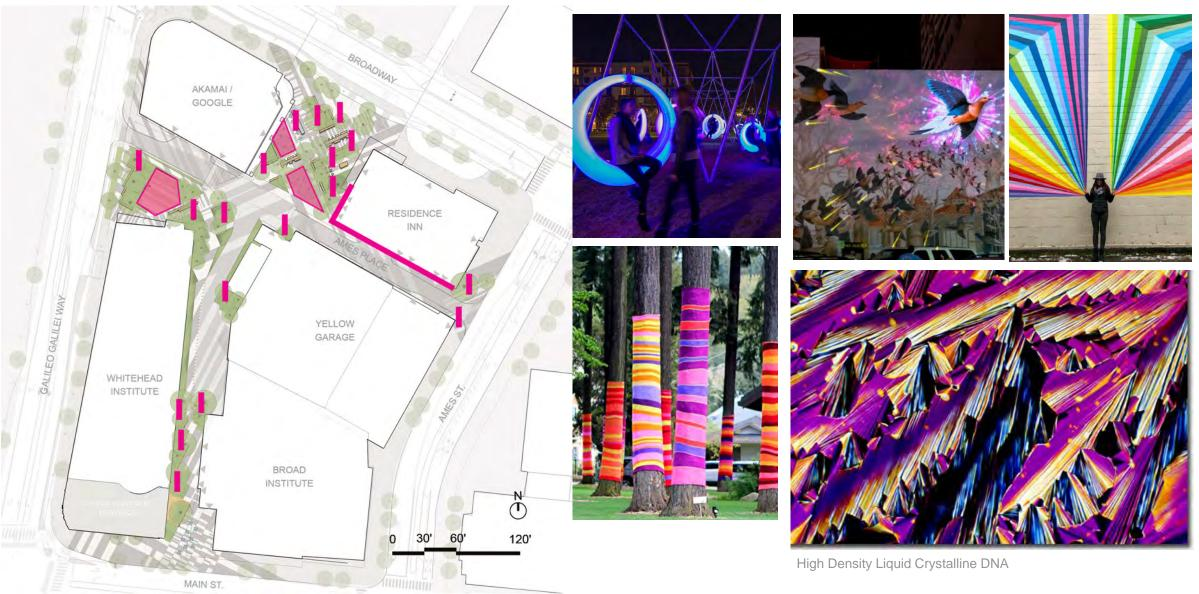
Nitsch Engineering







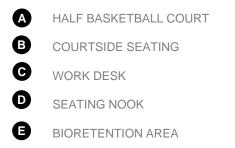


















Performance: 100 People



Yoga: 30 People

